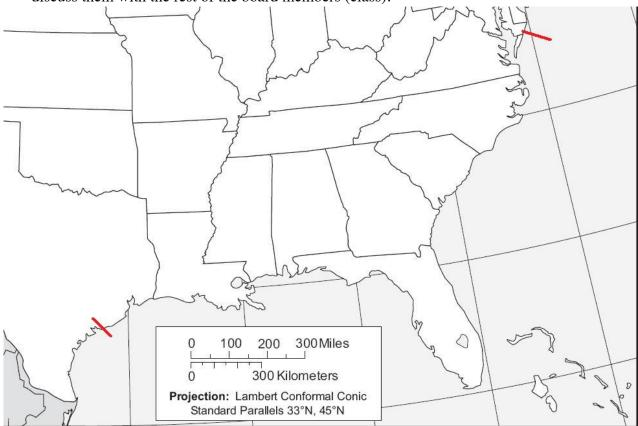
Making the Blockade a "Ria" lity	Name:
	Per: Date:

Report #1 Map of Confederate-Controlled Coastline

Directions:

- 1. Your task, as part of the Blockade Strategy Board is to come up with the best possible plan to limit or stop Confederate trade with Europe.
- 2. Looking at this map, place the Union naval fleets given to you in the best possible places to prevent this trade. Where you place them is up to you. You have 15 fleets of ships at your disposal. Use a small dot in the water to represent each fleet.
- 3. Once your group has placed all 15 fleets, answer the questions that follow and be prepared to discuss them with the rest of the board members (class).



Courtesy of the Arizona Geographic Alliance

Question #1 – Explain the reasoning behind your placement of the blockade. (Why did you place	
the fleets where you did?)	



Question #2 – What additional information might help you prepare this plan?	
Question #3 – What are some problems you can already see in the early stages of this	plan?



Making the Blockade a "Ria"lity	Name:
Ç	Per: Date:

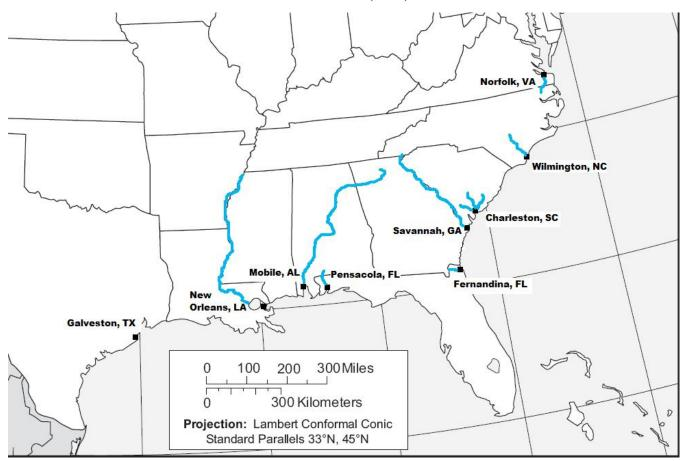
Report #2 Map of Confederate-Controlled Coastline w/ Ports and Rivers

Directions:

4. Looking at this new information, reposition your 15 fleets on this map.

Recall the limitations:

- i. Ships cannot be placed directly on the shoreline, as they will run aground.
- ii. All ports have protection that can destroy ships if placed too close.
- 5. Once your group has placed all 15 fleets answer the questions that follow, and be prepared to discuss them with the rest of the board members (class).



Courtesy of the Arizona Geographic Alliance

Question #1 – Explain the reasoning behind your placement of the blockade. (Why did you place the fleets where you did?)



uestion #2 – How did this new information help in making your decisions?	
uestion #3 – Do you feel the plan would effective as you have it now? Why or why not?	
uestion #4 – What are some problems made evident now?	

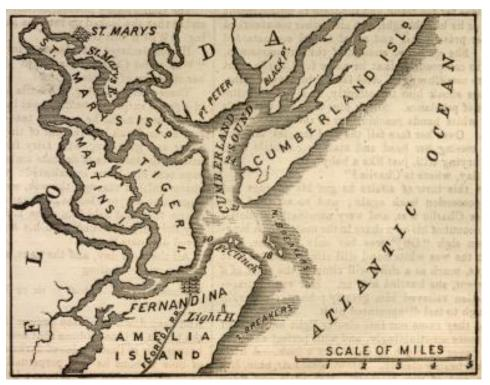


Making the Blockade a "Ria" lity	Name:
·	Per: Date:

Report – Port at Fernandina, FL Map of Fernandina, FL

Directions:

- 6. Looking at this historical map of Fernandina and Cumberland Sound (drowned river valley) provided to you by your scouts, place your fleet to effectively block trade from leaving this port. You are given 1 fleet of 5 ships to complete this task. (Use 1/8 inch long dark lines to represent each ship)
- 7. Once your group has placed all 5 ships, answer the questions that follow and be prepared to discuss them with the rest of the board members (class).



Courtesy of Sons of the South (www.sonsofthesouth.net)

Question #1 – Explain the reasoning behind your placement of the blockade. (Why did you place	
he ships where you did?)	



Question #2 – What was different about plotting your ships o	n this report as opposed to the
others?	
Question #3 – Which of the three reports was most effective in	n allowing you to blockade? Why?



Making the Blockade a "Ria"lity	Name:
	Per: Date:
Report -	- Port at Mobile, AL

Map of Mobile, AL

Directions:

- 8. Looking at this historical map of Mobile and Mobile Bay (drowned river valley) provided to you by your scouts, place your fleet to effectively block trade from leaving this port. You are given 1 fleet of 5 ships to complete this task. (Use 1/8 inch dark lines to represent each ship)
- 9. Once your group has placed all 5 ships, answer the questions that follow and be prepared to discuss them with the rest of the board members (class).



Courtesy of Sons of the South (www.sonsofthesouth.net)

Question #1 - Explain the reasoning behind your placement of the blockade. (Why did you place	
the ships where you did?)	



Question #2 – What was different about plotting your ships o	n this report as opposed to the
others?	
Question #3 – Which of the three reports was most effective in	n allowing you to blockade? Why?



Making the Blockade a "Ria" lity	Name:
·	Per: Date:

Report – Port at Savannah, GA Map of Savannah, GA

Directions:

- 10. Looking at this historical map of Savannah and Tybee Sound (drowned river valley) provided to you by your scouts, place your fleet to effectively block trade from leaving this port.
- You are given 1 fleet of 5 ships to complete this task. (Use 1/8 inch dark lines to represent each ship)
 - 11. Once your group has placed all 5 ships, answer the questions that follow and be prepared to discuss them with the rest of the board members (class).



Courtesy of Sons of the South (www.sonsofthesouth.net)

Question #1 – Explain the reasoning behind your placement of the blockade. (Why did you place the ships where you did?)





uestion #2	– What was	different abo	out plotting	your ships	on this rep	ort as oppos	sed to the
uestion #3	– Which of t	he three rep	orts was mo	ost effective	e in allowing	g you to bloo	ckade? Why?



Making the Blockade a "Ria"lity	Name:
	Name: Per: Date:
Report – Port at V Map of Wilm	
<u>Directions</u> :	
12. Looking at this historical map of Wilmington	and the Cape River Valley (drowned river valley)
provided to you by your scouts, place your fle	et to effectively block trade from leaving this port.
You are given 1 fleet of 5 ships to complete the	nis task. (Use 1/8 inch dark lines to represent each
ship)	
13. Once your group has placed all 5 ships, answer	er the questions that followand be prepared to
discuss them with the rest of the board member	ers (class).
PLCOS WILL STORY OF THE STORY O	WILMINGTON ON BOTH WILL ON B

Courtesy of Sons of the South (www.sonsofthesouth.net)

Question #1 – Explain the reasoning behind your placement of the blockade. (Why did you place				
the ships where you did?)				



Question #2 – What was different about plotting your ships on	this report as opposed to the
others?	
Question #3 – Which of the three reports was most effective in	allowing you to blockade? Why?



Making the Blockade a "Ria" lity	Name:	Name:		
	Per:	Date:		

Report – Port at Charleston, SC Map of Charleston, SC

Directions:

- 14. Looking at this historical map of Charleston and the Charleston Harbor (drowned river valley) provided to you by your scouts, place your fleet to effectively block trade from leaving this port. You are given 1 fleet of 5 ships to complete this task. (Use 1/8 inch dark lines to represent each ship)
- 15. Once your group has placed all 5 ships, answer the questions that follow and be prepared to discuss them with the rest of the board members (class).



Courtesy of Sons of the South (www.sonsofthesouth.net)

Question #1 – Explain the reasoning behind your placement of the blockade. (Why did you place the ships where you did?)



Question #2 – others?	What was different	t about plotting	your ships on	this report as o	opposed to the
Question #3 –	Which of the three	reports was mo	st effective in	allowing you to	blockade? Why?



Making the Blockade a "Ria"lity	Name: Date:		
Assessment - Making the Blockade	a "Ria"lity		
Part One An "I am" poem will be started in class, completed at home (if needed) and be shared with the class tomorrow. Grading : The "I am" poem will be graded by assigning 1 point to each line that should be accurately completed (or 17 points) plus 1 point for title, and 2 points for good effort.			
"I am" Poem			
<u>Directions</u> – Take on the part of a ship in the Union blockade, a r	ria (drowned river valley), or a southern		
port city (name the city), and on a separate sheet of paper create a	an "I am" poem by completing each		
prompt below as if you were that object. The first and last "I am"	lines should be the same (i.e. "I am a		
ship in the Union blockade"):			
I am			
I wonder			
I hear			
I see			
I am			
I pretend			
I feel			
I touch			
I worry			
I cry			
I am			
I understand			
I say			
I dream			
I try			
I hope			
I am			



Assessment - Making the Blockade a "Ria"lity

Part Two Answer the following essay question in 5 to 7 complete sentences. Be sure to address all parts of the question.

Essay

What impact or significance did the physical geography of southern ports have on influencing the outcome of Winfield Scott's Anaconda Plan? Use a specific example to make your argument.

Grading: Use the following rubric to grade each essay answer:

- 4: Student accurately describes how a ria is formed, uses a case study example and explains the impact of drowned river valleys (rias) thoroughly and accurately in regards to the Civil War.
- 3: Student uses a case study example and explains the impact of drowned river valleys (rias) thoroughly and accurately in regards to the Civil War.
- 2: Student mentions rias but does not use a case study example or provide depth of explanation
- 1: Student does not mention rias or provide an accurate example.

